

Coordination Meeting
June 16, 2009



AFCOM

#### Agenda

- Introductions
- Summary of Project
- Station Issues (Feedback)
- Summary of Small Starts Process
- Preliminary Screening Criteria (Feedback)
- Other Issues



#### Overview of Alternatives

- Three service alternatives
  - Yarmouth
  - Brunswick (Bath)
  - South Auburn (Lewiston)
- Three route alternatives:
  - Saint Lawrence and Atlantic Railway (SLR)
  - Pan Am Railway
  - Express Bus
- Five Portland terminal alternatives:
  - Bayside (SLR)
  - India Street (SLR)
  - Union Station (Pan Am)
  - Center Street (Pan Am)
  - Monument Square (Express Bus)



#### **Brunswick Service**

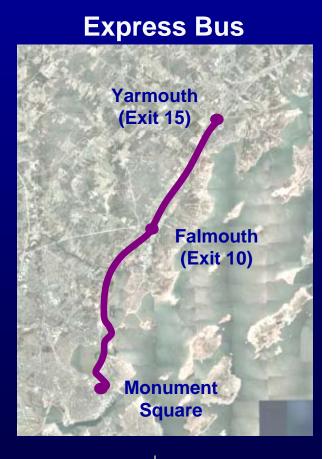
SLA Pan Am **Express Bus** Brunswick Bath Brunswick Brunswick Freeport Freeport Freeport **Yarmouth** Yarmouth Jct Yarmouth (Exit 15) (Exit 15) Cumberland almouth Falmouth (Exit 53) Falmouth (Exit 10) (Exit 10) **Union Station** India Street Monument Square Center Street



#### Yarmouth Service













## **Yarmouth Service Statistics**

- 22 Roundtrips per Weekday
- Service Headways
  - 30 minute peak
  - 60 minute offpeak
- First trip arrives Portland: 6:45 AM
- Last trip departs Portland: 10:55 PM



## SLR Service to Yarmouth

#### **Stops**

- Yarmouth
- Falmouth
- Portland (Bayside or India Street)

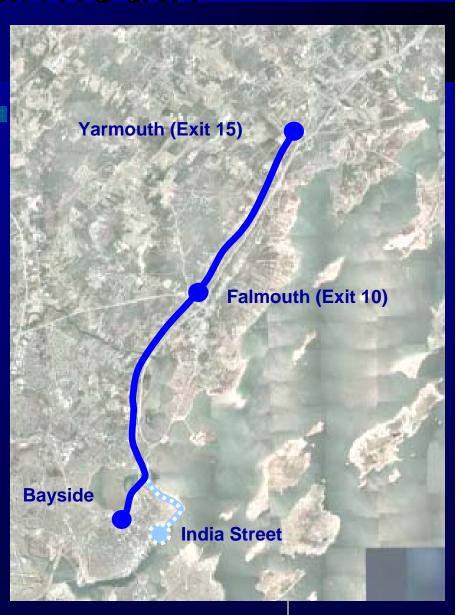
Yarmouth to Bayside: 17 minutes
Yarmouth to India Street: 18 minutes

9.3 miles to Bayside10.1 miles to India Street

#### Required Infrastructure Upgrades

- Reconstruct Union Branch
- Build new bridge over Back Cove
- Rebuild SLR Main



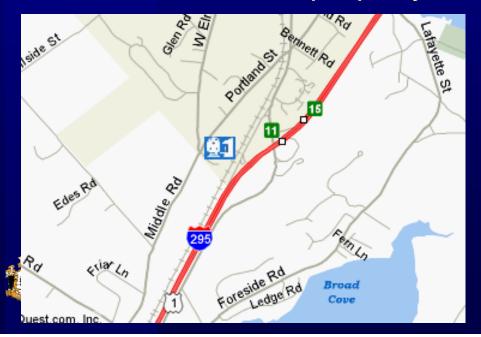


#### **SLA Route**

## Yarmouth Station I-295 (Exit

**15**)

- Conveniently located of I-295 at Exit 15
- ~ 1 mile south of Yarmouth Center
- Station near MDOT property





AECOM





#### Pan Am Service to Yarmouth

#### Stops

- Yarmouth Jct
- Cumberland
- Falmouth
- Portland (Union Station or Center Street)

Yarmouth Jct to Union Station: 20 min Yarmouth Jct to Center Street: 26 min

13.5 miles to Union Station 15.6 Miles to Center Street

#### Required Infrastructure Upgrades

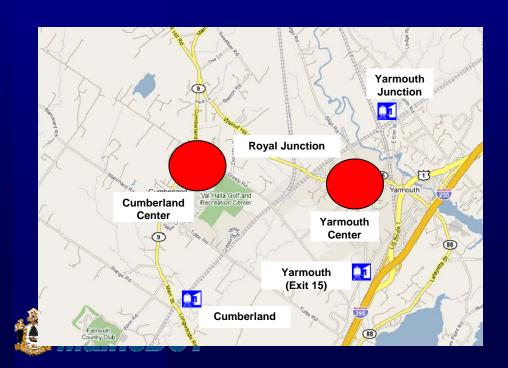
Upgrades to Pan Am Freight Main and Commercial Street





# Pan Am Route Yarmouth Jct Station

- ~ 1 mile north of downtown Yarmouth
- ~0.2 miles east of Yarmouth Junction
- Land for station development









## Express Bus Service to Yarmouth

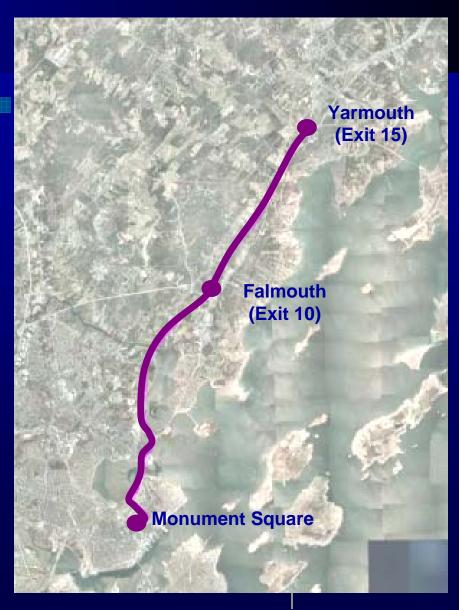
#### **Stops**

- Yarmouth
- Falmouth
- Monument Square

10.4 miles to Monument Square

Operate on shoulders where available

**Downtown Distribution loop** 

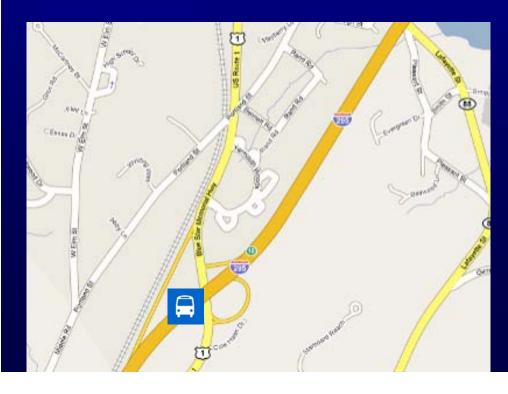




#### **Express Bus**

# Yarmouth I-295 (Exit 15)

- Conveniently located off I-295 at Exit 15
- Park-n-Ride Stop
- Near MDOT property





AECOM





## **Small Starts Summary**

- Capital costs associated with new fixed guideway systems, extensions, and bus corridor improvements
- Requests under \$75 million and total project costs must be under \$250 million
- In addition, Small Starts eligible if:
  - (a) meet the definition of a fixed guideway for at least
     50 % of the project length in the peak period
  - (b) be a new fixed guideway project, or



## Small Starts (cont.)

- (c) be new corridor-based bus project with all of the following minimum elements:
  - Substantial transit stations
  - Traffic signal priority/pre-emption, to the extent, if any, that there are traffic signals on the corridor
  - Low-floor vehicles or level boarding
  - Branding of the proposed service
  - 10 minute peak/15 minute off peak headways or better while operating at least 14 hours per weekday



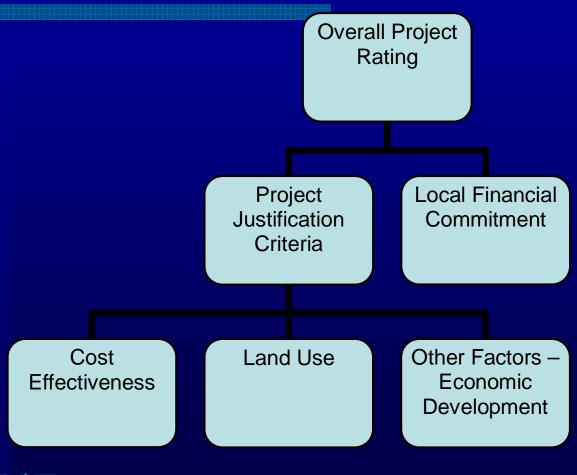
# Small Starts Funding (FY10)

\$174 Million for 16 projects

Maximum grant \$54.5 Million



#### **Small Starts Criteria**





#### FTA Small Starts Evaluation Criteria

- Cost Effectiveness (which is a combined measure of annual travel time savings and annualized cost)
- Total Cost compared to State and Local Financial Capacity
  - Capital cost (including highway or rail improvements including railroad bridge costs)
  - Operational cost
- Transportation Measures (which would be roughly proportional to vehicular emissions)
  - Level of Service
  - Total System Vehicle Miles Traveled
  - Total System Vehicle Hours Traveled
- Land Use
  - Existing Land Use Patterns
  - Transit supportive plans and policies
  - Performance and impact of these policies



## **Small Starts Ratings**

 New project justification ratings for FY 2010

#### **KEY DRIVERS**

- 30% Cost Effectiveness
- 30% Land Use
- 30% Economic Development



# Preliminary Screening Criteria

- Cost (higher weighting)
- Leveraging existing Investments
- Land use/economic development benefits
- Ridership
- Service to transit-dependent population and social equity
- Impact on highway congestion
- Support of Maine's Sensible Transportation Policy Act (STPA)
- Availability of right-of-way
- Impact of grade crossings
- Others?



## Next Steps

- Phase 1 Alternatives Evaluation
- Selection of Alternatives for Phase 2 Evaluation
- Phase 2 Evaluation
  - Further Development of Alternatives
- Selection of Preferred Alternative
- Small Starts Assessment

